

Asian Journal of Research in Zoology

Volume 6, Issue 4, Page 122-133, 2023; Article no.AJRIZ.108983 ISSN: 2582-466X

Impact of Mangrove Deforestation on Fiddler Crab Distribution and Soil Physico-chemistry at Eagle Island, Rivers State

Ibiene W. Dick-Abbey ^a, Aroloye O. Numbere ^{a*} and Peace K. Ohia ^a

^a Department of Animal and Environmental Biology, University of Port Harcourt, Chioba P.M. B 5323, Nigeria.

Authors' contributions

This work was carried out in collaboration among all authors. All authors read and approved the final manuscript.

Article Information

DOI: 10.9734/AJRIZ/2023/v6i4130

Open Peer Review History:

This journal follows the Advanced Open Peer Review policy. Identity of the Reviewers, Editor(s) and additional Reviewers, peer review comments, different versions of the manuscript, comments of the editors, etc are available here: https://www.sdiarticle5.com/review-history/108983

> Received: 11/09/2023 Accepted: 16/11/2023 Published: 22/11/2023

Original Research Article

ABSTRACT

Mangrove forest in the Niger Delta and its associated biotic and abiotic has been greatly impacted by several factors, some natural and others anthropogenic in nature. Anthropogenic activities have negatively affected the organisms that inhabit the forest resulting in the decrease in size of population of fiddler crabs (*Uca tangeri*). To investigate the influence of anthropogenic activities on the mangrove habitat, burrow distribution and population of fiddler crabs and soil physico-chemistry were determined in forested and deforested sites. Burrows and number of crabs outside burrows were counted while samples of soil were retrieved and moved to the laboratory for the determination of cadmium (Cd), lead (Pb), total hydrocarbon content (THC) and Zinc (Zn) using atomic absorption spectrophotometer. The conclusions show a lack of significant difference in

^{*}Corresponding author: Email: aroloyen@yahoo.com;

burrow distribution between forested and deforested areas (P>0.05). Contrastingly there is significance in the difference in crab population in forested and deforested sites. (P<0.05), which showed that there were more crabs in deforested areas than forested areas. There was also a significant difference in chemical and microbial population (P<0.05). There was higher THC in deforested areas, which was probably impacted by the heavy-duty vehicles used to cut down the trees. The result implies that human activities of deforestation and pollution influence crab population and soil physicochemistry in mangrove forest.

Keywords: Mangrove forest; deforestation; soil physicochemistry; heavy metal; fiddler crabs; bioturbation; burrow construction; bioengineers.

1. INTRODUCTION

With the earth's population ever increasing and an obvious need for urbanization and industrialization coupled with economic inequalities has brought human dependence on the environment and its resources to a point of degradation, depletion and in some cases, a threat of partial or total extinction. The vital environment provides support and sustenance to humans. One of such environmental ecosystems that has over time been researched and found to be very crucial to support and the sustenance of coastal communities is the mangrove forest ecosystem also known as tidal forest or coastal woodland. The mangrove forest ecosystem made up chiefly of mangrove trees, boast of a luxuriant assemblage of flora and fauna working to create an ecological balance. Mangrove forests tend to comparatively flourish on low energy, sedimentary littoral coastlines of the Torrid Zone and sub-torrid zone between 30°N and 30°S latitude [1]. Tides overflow these aquatic forest communities daily and bi-daily, with seasonal and continual freshwater supplies [2]. As defined by Spalding et al., [3], the mangrove forest is often a torrid zonal community of plants of high saline-tolerance that inhabits the intertidal areas. The trees of the mangrove are physiologically and morphologically adapted to the littoral environment's conditions, which include high and unpredictable salt levels, anoxic conditions, limited availability of nutrition, and movement of substrate [4]. An approximate of 73 species and hybrids of mangrove exist in 123 nations and regions worldwide [3], spanning about 137,760 km²-152,360 km² of the earth's surface [5], however they represent a severely threatened coastal forest habitat. Mangroves cover the western coast of Africa from Mauritania to Angola in the Gulf of Guinea, with roughly one third being in the Nigerian region of the Niger Delta. By estimation, mangroves cover about 32,000 km² in Africa, making up a little less than 20% of

the earth's coverage [6]. The spread of the tidal forest in the Niger Delta constitutes around 35% of all mangroves in West Africa. With a total size of around 105,000 hectares, Nigeria is home to the most expansive mangrove forest in the African continent and third in order of size on the earth's coverage [7].

The Niger Delta region is home to the majority of the mangrove forest in Nigeria, which is believed to be one of the more impacted in terms of mangrove exploitation in the world. Nwosu [8] opined that mangrove ecosystem in Nigeria is counted among the most expansive and abundant reserves of biodiversity on earth, comprising mangrove trees and shrubs, ferns and palms, in addition to a rich diversity of fauna micro-organisms, includina crustaceans. molluscs, amphibians, fishes, reptiles, birds and mammals. Agreeing with Oyieke, [9] that with about 2,145 species of plants and animals, the Nigerian mangrove environment is estimated to have the richest biodiversity in the sea, providing roughly 25% of all biological output.

The Nigerian mangrove ecosystem has always provided ecological support to coastal communities and its population such that in most communities where their deforestation and depletion is extreme, it has brought on adverse effects [10,11]. In addition to providing vital ecological benefits to humanity, mangroves supply a variety of items. They produce a range of plant-based products, enhance the quality of water, supply fish and shellfish to nearby settlements, promote coastline stability, sustain the near-shore fisheries food chain, and engage in carbon sequestring. Also, they function as habitat for various fish species. Additionally, [12] noted that mangroves serves as a source of firewood, medicinal decorations, and honey for the native community. Mangrove ecosystems in addition to absorbing the energy from waves and wind, also control the quality of water of the coastlines through sedimentation and uptake of nutrition. The Nigerian mangrove forest belt, according to Chima & Larinde, [13], has the potential to protect rural coastal communities from extreme weather events brought on by climate change. This is because rising sea levels are expected to raise flooding risk in low-lying coastline regions, which will in turn make coastal cities more vulnerable on a physical and socioeconomic level.

Mangroves as recognized by Numbere [14] are very tolerant and resilient but because they live close to their tolerance limits, [15] further disturbances pose major threats to their existence and sustenance. Mangrove forest habitats are among the most vulnerable natural habitats on the planet, with almost half of the global area already destroyed [3]. Human activities are still a basic driver of mangrove ecosystem deterioration and loss in all regions of world [16]. Oil leakages, excessive the exploitation for fuel wood, conversion to various types of development, dredging and industrial release of waste, and unfettered growth of Nypa fruticans (nypa palm) are some of the biggest factors threatening the mangroves in the Niger Delta [17]. Among the rich biodiversity of the mangrove forest ecosystem, exist a fauna whose activities many scholars have agreed to be quite vital to the sustenance of the mangrove forest. Clearly marked out by its distinctively asymmetric claws, fiddler crabs are located in mangroves, in salt marshes, and on sandy or muddy beaches of West Africa, the Western Atlantic, the Eastern Pacific, Indo-Pacific and Algarve region of Portugal (Mokhtari et. al., 2015). They are macrofauna common benthic in coastal areas.

Though debatable, fiddlers are counted amongst the most ecologically vital fauna within the mangrove ecosystems, playing an important part as a result of their bioturbation and burrowing activities, resulting in the engineering of the ecosystem [18]. Their activities in outlining and constructing interconnections of burrows within the soil is an exhibition of their architectural prowess. Fiddler crabs (Uca tangeri) have been known to function as bio-monitoring agents in measuring the extent of human disturbance in mangrove environment [19] because their burrow constructing behaviours are highly impacted by human influences and disturbance. Burrow building activities of fiddlers and other crab population are quite vital to the survival of the mangrove ecosystem. At low tides, fiddler crabs gather up debris and relocate seedlings from one

region of the mangrove environment to another. causing the establishment of zonation patterns in tidal woodlands. Fiddlers affect formation of sediment by their bioturbation actions, amongst which includes re-designing burrows, cutting outlets for ventilation, creating flow pathways, and constructing defensive barriers against external invaders [18]. In addition, their burrowing affects the chemistry of soil by altering the soil pH, heavy metal content, nutritional, and dinitrogen oxide levels (Sarker, 2020). The objectives of the study were to (i) to determine the fiddler crab population in the forested and deforested area, (ii) to evaluate the burrow distribution between forested and deforested areas, (iii) to compare the microbial population in forested and deforested areas and (iv) to determine heavy metal concentration between forested and deforested areas.

2. MATERIALS AND METHODS

2.1 Description of Study Area

Several parts of a deforested region and sandfilled mangrove forest on Eagle Island, Port Harcourt local government, Rivers State, Niger delta, Nigeria, were studied. The complete layout of Eagle Island encompassed a total area of 62.26 hectares, with 621 sections of varying parcel area (square metres), including portions dedicated for leisure and commercial uses. It is flanked to the north by Rivers State University, to the west by Diobu townships, to the east by the Nigerian Agip Company Limited, and to the south by rivers and marshes that serve as grounds for several industries. The area was bought and planned purely for residential uses; prior to its acquisition by the State government, the area was covered with vegetation, agriculture, mangroves, and marsh [20]. The layout is no longer complete and free of incursion; it has been characterised by encroachment and unlawful purchase and development by individuals, government workers, and natives. with all restricted areas impacted. Eze & Goodwill [21] in a research reviewing the original map of Eagle Island concluded that the rate of encroachments especially on land parcels reserved for building houses were very high. There are a combination of mangrove and nonmangrove species growing in the area. The major species of mangrove found in the area are: red (Rhizophora racemosa), black (avicennia germians) and white (laguncularia racemosa) while the non-mangrove species are mostly grasses like *m. longibracteatus* [19]. Some Nypa

Dick-Abbey et al.; Asian J. Res. Zool., vol. 6, no. 4, pp. 122-133, 2023; Article no.AJRIZ.108983

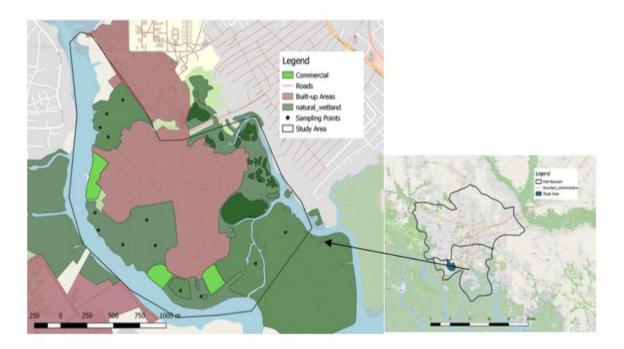


Fig. 1. Map of the study area with sample points at Eagle Island, Nigeria

palm species (*Nypa fruticans*) can also be found in the area. The sand-filled area also has a large population of *Uca tangeri*, a species of fiddler crab. With a pH of 7.5, the soil is slightly alkaline. The soil temperature is 26.10ppm, the salinity is 1.16ppt, and the total dissolved solids are 360×10ppm. The area is primarily divided into two seasons: wet and dry, which last from March to October for wet seasons and November to March for dry season [22].

2.2 Experimental Design

This research was carried out in the year 2021. Sample collection spanned between the months of July through December. Within this period, a monthly visit to the sample site was carried out for observation and sample collection totally about six visits to the sample site. During each visit to the sample site, soil samples were collected using soil auger 5cm below soil surface from both afforested and deforested site of the mangrove for further laboratory analysis and comparison. The sandy soil is composed of 90% sand, the semi-muddy soil is composed of 30% clay and 50% sand, and the muddy soil is composed of 90% silt. The soils were recognised and classified in situ using the soil textural triangle and western Nigerian soil qualities [23]. The sample locations were geolocated using a Gamin GPS, and photographs and video of the site were taken to ensure precise counting of the fiddler crab population and burrow distribution. Thirty images were examined over the research area, and the number of burrows and crabs recognised and tallied in both wooded and deforested regions. These figures were saved in an excel spreadsheet.

2.3 Sampling and Collection of Field Data

2.3.1 Sampling

During each visit to the sample site, a hand-held soil augur was used to retrieve soil sample 5cm below the soil surface from the afforested and deforested regions of the site. The soil was transferred to a properly labelled polyethylene bag and moved to the laboratory for further analysis.

2.3.2 Collection of field data

- (i) Method for inventorying the population of fiddler crab: A DJI Drone was deployed to take aerial photographs of the crabs when they are feeding on the coast during low tide. In addition, cameras were used to take photographs of the crabs at strategic points on the study site.
- (ii) Procedures for identifying burrows: Five line transects that were spaced 20 m apart were created within the burrow areas in both the forested and deforested sites. All

identifiable crab burrows within each transect were counted and recorded.

- (iii) Method of sampling the microbial population in soil: After collecting the soil sample 5 cm below the surface using a soil augur the samples were placed in a container and sent to the laboratory for analysis as follows:
- (iv) Strategy for determining the concentration of heavy metals and microbial population
- (v) The collected soil samples were also analysed to determine the heavy metal concentration as follows: Extraction of heavy metals followed the methods of Aigberua & Tarawou [24]. It involves the air drying of 0.25g of soil sample, which is weighed into a Teflon inset of a microwave digestion vessel and 2ml concentrated (90 %) nitric acid (Sigma-Aldrich, Dorset, UK) added. A microwave accelerated reaction system (MARS Xpress, CEM Corporation, Mathews, North Carolina, USA) was used to extract the metals. The detection limit for the metals analysed in mg/l ranged from 0.001-0.002 [25]. Determination of microbial population in soil.

The total heterotrophic bacteria THB) is estimated by weighing 1g of soil into 9ml of diluents (0.85% NaCl) under aseptic condition. It is shaken and homogenized and 0.1ml sample collected and inoculated in a nutrient agar plate (NA). The plate is kept at 37C for bacteria to grow. The bacterial culture is then viewed under an electron microscope. Similar process is followed for the total heterotrophic fungi (THF), but the difference is that the sample is inoculated on a potato dextrose agar (PDA) and allowed to remain for 3 to 5 days. The fungal growth is then examined in a microscope using lactophenol cotton blur stain with ×400 magnification.

2.3.3 Analysis and processing of laboratory data

The results derived from the laboratory analysis were entered into an excel file and determined statistically based on the research question and

obiectives. An analysis of variance (ANOVA) was carried out since there was multiple samples i.e.,>2 per block (n=30) to test for any significance in difference in soil metal concentration between the forested and deforested areas (Quinn & Keough, 2002). Logarithmic transformation of the data was undertaken to meet assumptions of normality homoscedasticity (Logan, 2011). and Furthermore. Pearson's product-moment correlation was done to compare whether there was any significant difference between number of burrows and crab populations in both forested and deforested areas in the study site. All analysis was done in R statistical environment 4.2.2(R Development Core Team).

3. RESULTS

3.1 Burrow Distribution

The ANOVA result reveal that there is no significant difference in the number of burrows in forested and deforested area ($F_{1, 28} = 3.92$, P>0.05) Although there is no significant difference in the number of burrows in deforested and forested areas, Table 1 and Fig. 2 reveal that there were more burrows in deforested than forested areas in all sites.

3.2 Crab Population

The ANOVA result that there is a significant difference in the number of crabs in forested and deforested areas. There were more crabs in deforested areas in all sites (Table 2, Fig. 3).

3.3 Correlation between Crab Population and Burrows

There was little or no correlation between crab population and burrow distribution {t = -0.14919, df = 28, *p*-value = 0.8825; cor = -0.02818282, (Figs. 4 and 5)}. However, the negative correlation sign means that there is a tendency for the crab population to reduce with increasing burrows.

Table 1. Number of burrows in forested and deforested areas at Eagle Island, Rivers State,Nigeria

Treatment	Site 1	Site 2	Site 3
Forested	50.00±10.58	60.00±9.00	110.00±27.79
Deforested	70.71±10.14	110.63±20.90	170.00±42.16

Treatment	Site 1	Site 2	Site 3
Forested	30±10.5	25±6.5	35±5.5
Deforested	55±5.1	70±20.3	85±10.6

Number of burrows in different sites



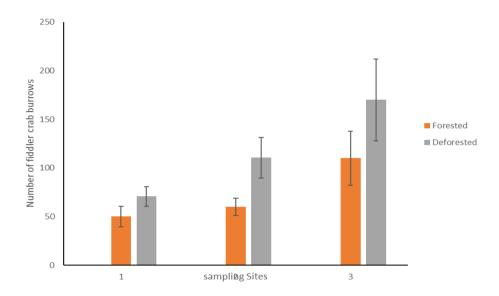


Fig. 2. Number of burrows counted in forested and deforested sites at Eagle Island, River State, Nigeria (±SE)

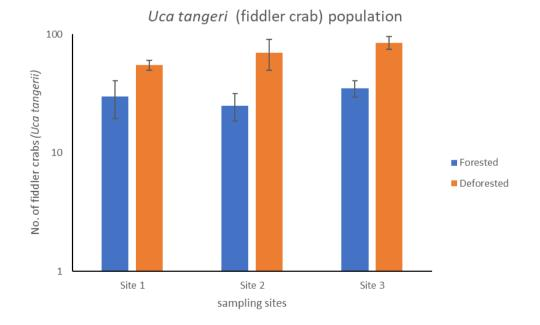


Fig. 3. Number of crabs counted in forested and deforested sites at Eagle Island, River State, Nigeria (±SE)

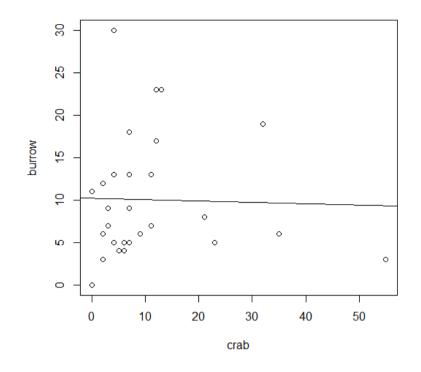


Fig. 4. Correlation of number of burrows and crab population in Eagle Island, Rivers State, Nigeria

The result of the principal component analysis of the crab distribution is shown in Fig. 5.

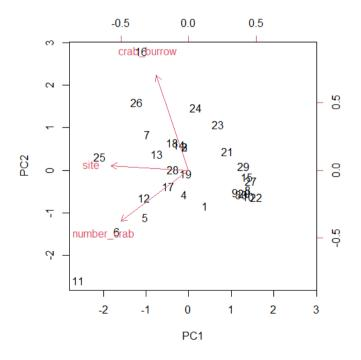


Fig. 5. Number of burrows are more than the number of crabs indicating many empty burrows without crabs as observed during field work at Eagle Island

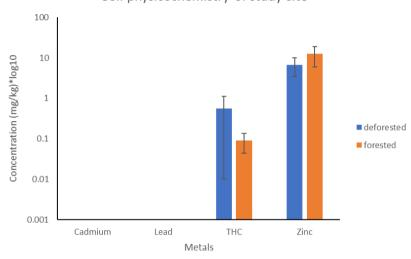
3.4 Soil Physico-Chemistry

The ANOVA result reveal that there is a significant difference in heavy metal concentration in deforested and forested sites $(F_{3, 20} = 5.60, P < 0.01, Table 3, Fig. 6)$. The result shows that THC has а higher concentration in deforested (0.56±0.55mg/kg) than forested (0.09±0.05mg/kg) area (Table 3). In Zinc contrast. concentration in forested (12.49±6.59 mg/kg) in higher than in the deforested (6.69±3.25 mg/kg) site. In all, Zinc has the highest concentration followed by THC

and Lead. Cadmium has the least concentration. Whereas the concentration of Cadmium and Lead were the same and did no vary significantly.

3.5 Microbial Population

The t-test shows that there is a significant difference between microbial population in forested and deforested areas (P=0.03, Fig. 7). There were higher bacterial and fungal populations in deforested areas compared to the forested areas (Fig. 7).



Soil physicochemistry of study site

Fig. 6. Metal concentration in deforested and forested soil at Eagle Island, Rivers State, Nigeria (±SE)

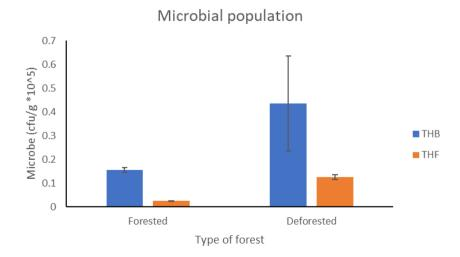


Fig. 7. Microbial population in forested and deforested areas in Eagle Island. Rivers State, Nigeria (±SE)

Metal	Cadmium	Lead	THC	Zinc
Deforested	0.001±0.00	0.001±0.00	0.56±0.55	6.69±3.25
Forested	0.001±0.00	0.001±0.00	0.09±0.05	12.49±6.59

Table 3. Mean concentration of metals in deforested and forested soils at Eagle Island, RiversState, Nigeria

4. DISCUSSION

4.1 Burrow Distribution

Our result reveal that statistically there were no significant difference in the number of burrows in forested and deforested areas. However, Fig. 2 shows that there were more burrows in deforested areas than in forested areas. During our field work we observed that crabs constructed more burrows in areas devoid of tree root, which is an adaptive mechanism to avoid constructing burrows in tough soil. In addition, it is observed that some of the burrows are dummies and have no crabs living inside. This is because the open environment is more dangerous compared to the area with trees which serve as a hiding place for the crabs when attacked. Unlike the tree climbing crabs such as the West African red mangrove crabs (Goniopsis pelii) the fiddler crabs are mainly ground-dwelling organisms so they need wider are to move, feed Generally crabs play a role in and mate. bioturbation, thus the loss of the crabs in the deforested site is not good for the ecosystem [26].

The construction of crab burrows is influenced by several conditions, amongst which are the presence of vegetative structures in the mangrove forest, texture of soil, safety from predatory elements and accessibility to resources. This is because softer soils make it easier for crabs to build burrows and to enable them to create deep tunnels and better architectural designs where they stay to breed and seek protection from external predators. The canopy cover of the mangrove trees provides protection from flying predators and a shelter from excessive weather elements. Thus, the result of this study reveals that there were more burrows in deforested areas than in forested areas (Table 1) [27] (Nobbs, 2003). Open spaces also provide more sunlight and rainfall that help to provide a refreshing environment to aid proper circulation of air to support the limited air within the burrows. The construction of more burrows in the deforested areas could also be a deceptive behavior by the crabs to evade capture by ground predators such as rodents and snake

that may enter the holes to devour the crabs as this is a known tactics by fiddler crabs to evade predators. But chief amongst these reasons is the increase in anthropogenic activities. The obvious presence of plastic waste and other waste materials and debris littered around the forested areas as observed during the period of this study could be a definite pointer to this fact. A lot of waste is disposed into the river and during high tides this waste is pushed into the mangroves and get trapped in their roots, when the tide subsides the waste create a cover on the ground that prevents the crabs from either accessing their burrows or building new ones. This makes the forested areas less habitable and the deforested areas a better alternative for burrow construction by the fiddler crabs.

4.2 Crab Population

The result shows that there is a significant difference in the population of crabs in both the forested and deforested areas of the study site. The higher number of crabs in the deforested areas is in line with the higher numbers of burrows in the deforested areas. The large crab population in deforested area shows a unique preference by the crabs for an open area to construct their burrows and live. This could be mainly because of four observed reasons namely (i) exposure to sunlight and aerobic conditions, (ii) land formation and nature of soil (iii) presence of predators and (iv) increased anthropogenic activities around the forest areas. Since the crabs live in burrows, they have limited air circulation, which makes them to build their burrows in an environment where they have access to oxygen circulation. Crabs also require a good amount of exposure to sunlight which helps to build up their shells through the provision of vitamin D. This is why during low tides a large number of crabs are found to bask under the sun to feed and mate. The nonpresence of trees makes the ground suitable for burrowing because of limited underground root parts that may prevent their ability to burrow easily. The presence of wide areas without trees provides a better ability to see and sense the presence of predators unlike the forested areas that has trees where predators hide to capture

the crabs. Also, since fiddler crabs communicate primarily through waving cues and signals, there usually is a preference to open spaces around the mangrove forest where visibility and sight is optimal. Fiddler crabs are very sensitive to predatory elements and as such will build burrows in areas where they sense less threats. Increased anthropogenic activities threaten the mangrove ecosystem and so fiddler crabs will seek to migrate to areas of less disturbance and as observed the forested area is more littered with waste and refuse which could be a sign of higher anthropogenic activities.

4.3 Correlation between Crab Population and Burrows

The study found a negative correlation between the number of burrows and crab population, which means the total number of burrows exceeds the total fiddler population (i.e., the more the burrow the lesser the crab population). This finding can be because many burrows are abandoned result as а of increased anthropogenic activities (sand mining, dredging, marine transport, fishing and hunting activities and pedestrian intrusion, etc.) in the study areas. In addition, many of the burrows are relics of thriving crab population before the advent of human-mediated activities. Other reasons could also be that more burrows are built not necessarily as habitats but as dummies to create diversion for predators. More burrows а construction also helps to aerate the ground for the crabs in terms of oxygen circulation. There is also an underground connection of the burrows to enable escape from predators.

4.4 Soil Physico-Chemistry

The deforested site has higher concentration of THC because of natural and anthropogenic The deforested site has no trees reasons. therefore, it has low quantity of ground surface litter, which is often decomposed by soil bacteria including the hydrocarbon utilizing bacteria. Hydrocarbon utilizing bacteria breaks down hydrocarbons and reduces the soil concentration. Anthropogenic factors include the deposition of used fuel by the bulldozers used to mow down the trees. Zinc. concentration on the other hand. is caused by natural weathering process that releases heavy metals from the parent sedimentary rocks beneath the earth crust. Therefore, high concentration of Zinc in the forested site may be caused by variability of heavy metals across the land surface in the study area as reported by previous research [28-31]. Increased zinc concentration at a given site is caused by a combination of human-mediated additions and natural weathering process whether the site is deforested or forested.

4.5 Soil Microbial Population

The deforested area has more organic products from plants and animal matter deposited by tidal currents as observed during the field work. In the same vein, waste products brought into crab burrows also contain remnants of food items taken into the ground by the crabs.

4.6 Impact of Deforestation

The cutting of the mangrove trees have direct and indirect effect on the ecosystem and the associated organisms. Some direct effect of the cutting of the mangrove trees are as follows:

- 1. Loss of mangrove trees
- 2. Loss of soil and soil nutrients
- 3. Displacement and loss of organisms that live on mangroves (e.g. Arboreal- and soil-based organisms) such as tree climbing crabs.
- In the same vein, the indirect effect of mangrove deforestation are as follows: Loss of the mangrove, which are a major carbon sequester leading to increase in global warming
- 2. Increase in coastal erosion due to soil loss and accretion
- 3. Loss of mangrove-associated organisms
- 4. Invasion by invasive species such as grasses and nypa palm

5. CONCLUSION

A world without mangroves will be significantly disadvantageous. Efforts must therefore be made to effectively discourage the negative trend of mangrove deforestation and attempts made at restoration of mangrove forest. These efforts must also include the protection of the fiddler crabs as their importance to the existence of a healthy mangrove ecosystem cannot be over emphasized. From the result of the experiment, the fiddler crab population and burrow distribution in the mangrove of Eagle Island has been greatly impacted by the anthropogenic activities over time. It is also clear that the surviving mangrove forest around the eagle island is under a viable threat of extinction if concerned authority do not rise to the occasion and take better informed decision that will lead to a cessation of further encroachment, sand filling and other anthropogenic activities that are currently threatening the existence of a mangrove forest and a vibrant fiddler crab population.

The data analyzed from this study when compared with previous studies from this site vividly portrayed fiddler crabs as bio indicators of a disturbed and diminishing mangrove forest and this concept could be further studied and even taught to the local population around coastal regions as a natural way of measuring the level of impact of human activities on nearby mangrove forest.

Conclusively, it is a fact even as proved by this study that the mangrove forest in Nigeria and its accompanying abiotic and biotic components like the fiddler crabs are under a real and potent threat that if not quickly and sufficiently addressed could deprive Nigeria of the immense benefits of a rich and vibrant mangrove ecosystem.

COMPETING INTERESTS

Authors have declared that no competing interests exist.

REFERENCES

- Giri C, Ochieng E, Tieszen LL, Zhu Z, Singh A, Loveland T, Masek J, Duke N. Status and distribution of mangrove forests of the world using earth observation satellite data. Global Ecology and Biogeography. 2011;20(1):154-159.
- Mazda Y, Kobashi D, Okada S. Tidal-scale hydrodynamics within mangrove swamps. Wetlands Ecology and Management. 2005;13:647-655.
- Spalding M, Kainuma M, Collins L. (Eds.). World Atlas of Mangroves. Hum Ecology. 2010;39:107–109.
- 4. Ellison JC, Jungblut V, Anderson P, Slaven C. Manual for mangrove monitoring in the Pacific Islands Region. SPREP, Apia; 2012.
- 5. Kainuma M, Baba S, Oshiro N, Kezuka M, Chan HT. Current status of mangroves worldwide. Middle East. 2013;624:0-4.
- 6. FAO & UNEP. Tropical Forests Resources Assessment Project: Tropical Africa, Tropical Asia, Tropical America. Food and

Agriculture Organization of the United Nations, Rome. 1981;3.

- Ndukwu BC, Edwin-Wosu NL. Changes in Specie Diversity due to dredged spoils in the Mangrove Forest of the Niger Delta, Nigeria. Udo, R.K., 1975. Geographical Regions of Nigeria. Ibadan, Heinemann; 2007.
- Nwosu FM. An overview of Nigeria's mangrove ecosystem: problems and prospects. In National Workshop on Coastal and Marine Biodiversity Management. ABGREMO/SU/TCDC/UNDP/UNOPS. Calabar. 2005;6-10.
- Oyieke HA. The impact of coastal changes on biological resources of Kenyan coastal waters. In Workshop Rep. IOC. 1996;105:302-306.
- Zogning LFR. Pressions humaines et stratégies de gestion durable des formations de mangrove de Tiko (Sudouest cameroun). Thèse de Doctorat en Géographie, Université de Yaoundé 1 (Cameroun). 2021;382.
- 11. Zogning LFR, Tchawa P, Mbaha JP. Mapping and Botanical study of pressures causing mangrove dynamics of Tiko (Southwest Cameroon), Open Access Library Journal. 2023;10:e9723.
- 12. Onyena AP, Sam K. A review of the threat of oil exploitation to mangrove ecosystem: Insights from Niger Delta, Nigeria. Global Ecology and Conservation. 2020;2 (22):1-12.
- Chima UD, Larinde SL.. Deforestation and degradation of mangroves in the Niger Delta Region of Nigeria: Implications in a changing climate. In 38th Annual Conference of the Forestry Association of Nigeria. 2016;38.
- 14. Numbere AO. Impact of invasive nypa palm (Nypa fruticans) on mangroves in coastal areas of the Niger Delta Region, Nigeria. Impacts of Invasive Species on Coastal Environments: Coasts in Crisis. 2019;425-454.
- Kathiresan K, Bingham BL. Biology of mangroves and mangrove ecosystems. Advances in Marine Biology. 2001;40:81-251.
- Zabbey N, Tanee FB. Assessment of asymmetric mangrove restoration trials in Ogoniland, Niger Delta, Nigeria: lessons for future intervention. Ecological Restoration. 2016;34(3):245-257.

- 17. Zabbey N, Hart AI, Erondu ES. Functional roles of mangroves of the Niger Delta to the coastal communities and national economy. Fisheries society of Nigeria. 2010;2:120-123.
- Kristensen E. Mangrove Crabs as Ecosystem Engineers; with Emphasis on Sediment Processes. Journal of Sea Research. 2008;59:30-43.
- 19. Numbere AO. Impact of Human Disturbance on Fiddler Crab (Uca tangeri), Burrow Morphology, Distribution and Chemistry at Eagle Island, Niger Delta, Nigeria. Journal of Marine Science. 2020;10:191-202.
- 20. Daminabo OA. The story of Port Harcourt: The Hanging Garden. New world publishing limited, Port Harcourt; 2013.
- Eze PI, Godwill PT. As-Built Assessment Mapping Of Eagle Island Layout, Port Harcourt, Nigeria: A Remote Sensing And Gis Techniques. Journal of Research in Environmental and Earth Sciences. 2022;8(4):10-17. ISSN(Online) :2348-2532.
- 22. Numbere A, Camilo G. Effect of pollution and seasonal changes on litter fall and accumulation in mangrove forest (Rhizophora species) of the Niger Delta, Nigeria. Journal of Environmental Science and Technology. 2018;11(2):86-94.
- 23. Smyth AJ, Montgomery RF. Soils and Land Use in Central Western Nigeria. Soils and Land Use in Central Western Nigeria; 1962.
- 24. Aigberua A, Tarawou T. Speciation and Mobility of Selected Heavy Metals in Sediments of the Nun River System, Bayelsa State, Nigeria. Environmental Toxicology Studies Journal. 2018;2(1).

- 25. Aigberua A, Numbere AO. Assessment of Dumpsite Soils in Mangrove Forest at Eagle Island, Nigeria: It's Effect on Potential Bioavailability of Heavy Metals in the Environment. J Pet Environ Biotechnol. 2019;10:390.
- Zilius M, Bonaglia S, Broman E, Chiozzini VG, Samuiloviene A, Nascimento FJ, Bartoli M. N2 fixation dominates nitrogen cycling in a mangrove fiddler crab holobiont. Scientific reports. 2020;10(1):1-14.
- Osborne K, Smith TJ. Differential predation on mangrove propagules in open and closed canopy forest habitats. Vegetation. 1990;89: 1-6.
- 28. Escarré J, Lefèbvre C, Gruber W, Leblanc M, Lepart J, Rivière Y, Delay B. Zinc and cadmium hyperaccumulation by Thlaspi caerulescens from metalliferous and nonmetalliferous sites in the Mediterranean area: implications for phytoremediation. New Phytologist. 2000;145:429-437.
- 29. Ajonina PU, Ajonina GN, Jin E, Mekongo F, Ayissi I, Usongo L. Gender roles and economics of exploitation, processing and marketing of bivalves and impacts on forest resources in the Douala-Edaa Wildlife Reserve, Cameroon. International Journal of Sustainable Development and World Ecology. 2005;12:161- 172.
- 30. Eaton AD, Clesceri LS, Greenberg AE, Franson MAH. APHA. AWWA, WEF, Standard methods for the examination of water and wastewater. 19th edn, Washington, DC, USA; 1995.
- 31. Numbere AO. Mangrove habitat loss and the need for the establishment of conservation and protected areas in the Niger Delta, Nigeria. Habitats of the World-Biodiversity and Threats. 2019;13.

© 2023 Dick-Abbey et al.; This is an Open Access article distributed under the terms of the Creative Commons Attribution License (http://creativecommons.org/licenses/by/4.0), which permits unrestricted use, distribution, and reproduction in any medium, provided the original work is properly cited.

> Peer-review history: The peer review history for this paper can be accessed here: https://www.sdiarticle5.com/review-history/108983